Decision Making in Collaborative Management of Protected Areas in Afghanistan: A Case Study from Band-e-Amir National Park, Bamiyan, Afghanistan



POYA Ghulam Hussain Master course student Tokyo University of Agriculture and Technology

Background of the Research (Aichi Biodiversity targets)

 Aichi Biodiversity Targets (COP10), October, 2010, Nagoya Japan. Strategic goal "C"

To improve the status of biodiversity by safeguarding ecosystems, species and genetic diversity

- The target, by 2020, at least 17 % of terrestrial and inland water, 10% of costal and marine are conserved globally.
- Afghanistan far away reaches this goal (10% by 2030)

Through

Effectively and equitably managed, ecologically representative and well connected systems of protected areas

Background - Collaborative management

- There are many documented examples of protected area collaborative management and its benefits (for an overview, see Kothari, 2006a)
- CM can be found in a range of countries, including those classified as 'developing' and those already highly industrialized or urbanized.
- CM is applied in a range of ecosystems, covering terrestrial, freshwater and marine.

Background (Number of the protected areas)

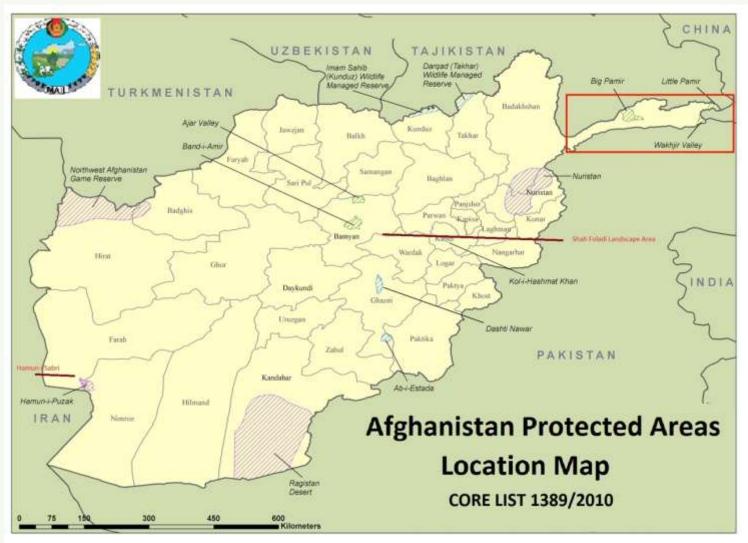
No	Country	Number of Protected Area
1	India	669
2	Sri Lanka	437
2	Iran	185
3	Pakistan	178
4	Myanmar	65
4	Bangladesh	47
5	Nepal	37
8	Maldives	26
9	Tajikistan	23
10	Afghanistan	17

Source: <u>http://protectedplanet.net/search</u>

Protected Area's back ground in Afghanistan

Date	scription of the protected areas status		
1950s -1973	Some areas set a site as hunting ground by royal family (Shank 1977)		
1974-1977	Four protected areas recognized by the Afghanistan Government e.g., Ajar valley (Shank 1977), totally covers 0.3% of the country's territory		
1978-1992	 8 more protected areas proposed across the country which is listed by the World Database on Protected Areas(WDPA). These 8 totally covers 5.9% of Afghanistan territory. (NEPA,2009 A report identifying priority zones for a protected area network in Afghanistan) 		
1993-2001	Absence of management because of war		
2002 – 2010	Official announcement of Band-e-Amir as a National Park. Development of a management plan . Establishment of Protected Area Committee(BAPAC) ⁵		

A map of Protected Areas of Afghanistan



Source: MAIL a report December, 2009

Background of the Research Trend of changes in governance

• Trend of changes in governance of PA in Afghanistan

Governance by Government(1 national agency in charge) (IUCN, Protected area governance, type A)

Shared Governance (collaborative management) (IUCN, Protected area governance type B)

- Engaging with local communities and involve them in decision making.
- Having local communities support and assistance in management activities and enforcement (National Protected Area System Plan of Afghanistan)

- Local community participation in decision making of NRM is important but its efficiency is depend to the condition of their participation (Bamiyan provincial council head, Sept. 2012)
- Since the establishment of the Band-e-Amir Protected Area Committee (BAPAC) the stakeholders perception in BAPAC is not identified (NEPA, Bamiyan provincial head, 2012)
- We work with the stakeholders to strengthening collaborative institutions like BAPAC (capacity building and technical support) (WCS, Band-e-Amir National Park, 2012)

Purpose of the Research

The purpose of the study is

- To identify the actual condition of decision making process by Band-e-Amir Protected Area Committee (BAPAC)
- Clarify the potential issues and problems which hinder the efficiency and quality of the decision making process in Band-e-Amir Protected Area Committee(BAPAC).

Objectives & Methods of the Research

No	Objectives	Research method
1	Selection of the study site	Field Observation / literature review
2	Understanding the BAPAC structure and its mechanism of decision making	Interview / literature review
3	Identifying the perception of the stakeholder groups representatives regarding BAPAC and its decision making process.	Interview /observation
4	Concluding the result of decision making process by BAPAC based on our finding from objectives 2 and 3	

Interview and field observation



a) A man in wheat farm
 in Band-e-Amir
 National Park , tells
 about BAPAC

 b) Interviewing BAPAC representative while cutting reeds in Band-e-Amir National Park



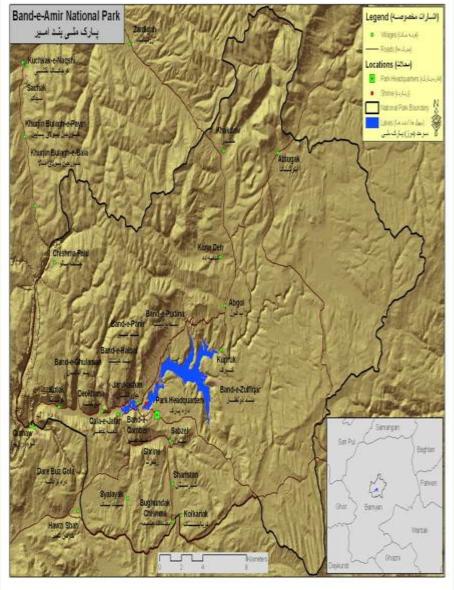
Objective - I

Research site selection and description

Study site outline

Band-e-Amir National Park

Location	185 Km in northwest of Kabul county's capital city and 55 km in west of the Bamiyan capital city		
Average Elevation	2900m from sea level		
Precipitation	500-600mm/ year		
Area	613.3km2		
Community	14 villages		
Population	3980people (MAIL2009)		
Ethnicity	Hazara, saied Shia Muslim		
Industry	Livestock, Farming(crops) , dry		
	land farming		
Tourism	A significant increase over the last years.		



Source :Band-e-Amir Management plan, 2011-2015

Research site description



Livelihood sources of the people in Band-e-Amir National Park



Research site description





Local people generating benefits from tourism

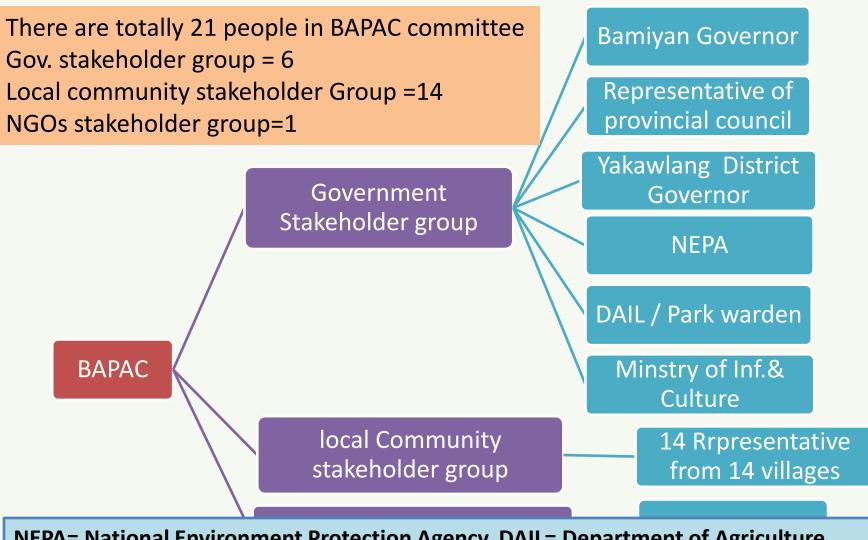
Objective - II

Band-e-Amir Protected Area Committee (BAPAC) and its mechanism for decisions making

- The establishment of Band Amir Protected Area Committee (BAPAC) was mandated by the interim protected area law(Interim Protected Area Tarzulamal).
- The committee established in 2007 and held its first meeting in Sept. 2007.
- It is a typical committee and is decided to be established in other protected areas too.
- Holds meetings at least 4 times a year.

2.1

 As a collaborative board making the decision, however, the final decision rest with the central authority at national level.



NEPA= National Environment Protection Agency, DAIL= Department of Agriculture Irrigating and Livestock, WCS = Wildlife Conservation Society

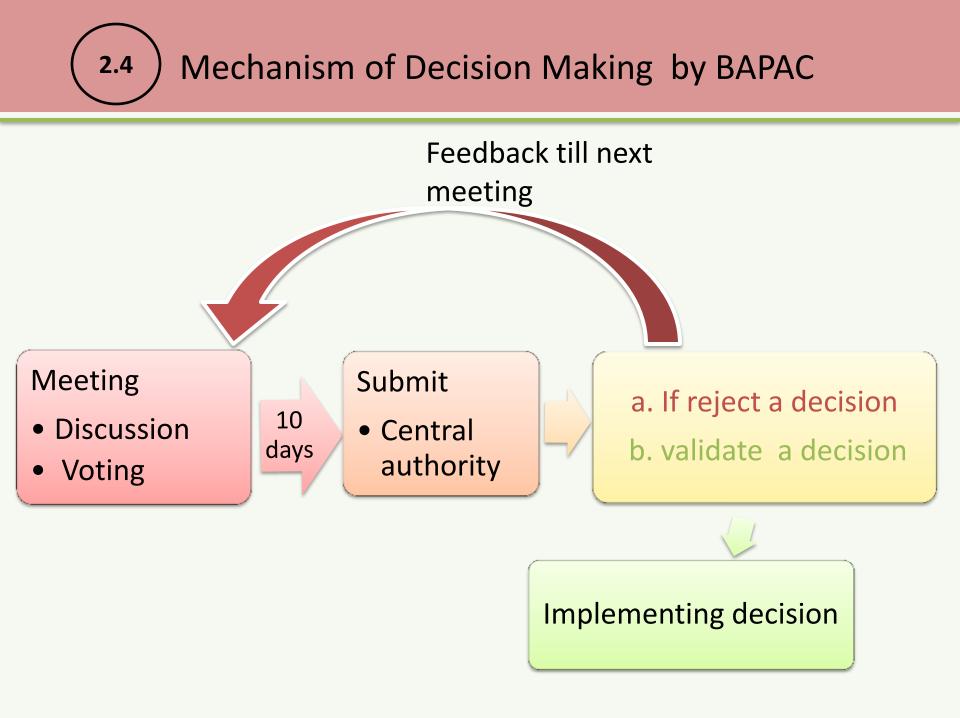


- Representatives from the local community are directly elected by the local people.
- The duration of one period is 2 years
- The current representatives from the community are all male.
- A significant number of illiterate and elementary education level
- social position (local elders , religious leader)
- The government representatives are mainly the head of their related departments.

Band-e-Amir Protected Area Committee (BAPAC) meeting



BAPAC meeting Band-e-Amir National Park , August , 2013





- The meeting is chaired by the provincial governor
- The park warden acting as secretary preparing the agenda and writing the minutes
- Voting members are the representative from the government and community
- The quorum is the presence of the majority of voting members of the BAPAC (less than 50 % cant make decision or amendment)
- The decision is approved by the majority (more than 50%) of the present members in the meeting

Objective - III

Perception of the stakeholder groups



Stakeholder group perception regarding BAPAC and its decision making process

Subject of perception	Community Stakeholder Group	Government Stakeholder Group	NGO Stakeholder Group
Structure of the BAPAC	Agree with the current structure	Some members don't agree , NEPA ask for the position of secretary	Agree with the current structure
Decision by BAPAC reflect community's concern and interest	Majority disagree , believe it reflects more government interest	Community stakeholder group holds insufficient knowledge	Local community need to be supported in terms of capacity building



Stakeholder group perception regarding BAPAC and its decision making process

Subject of perception	Community stakeholder groups	Government stakeholder groups	NGO stakeholder
Local community presence in BAPAC	Agree Connect local people with government authority 	Agree Cooperation management enforcement 	Agree O Better cooperation
Feedback of the central authority	 Unsatisfied Land tenure Alternative livelihood source 	Somewhat unsatisfied o Inadequate support	 Unsustainable O Unsustainable finance human resource problem
System of decision making	 Majority have positive perception 	 Have positive perception 	 Have positive perception

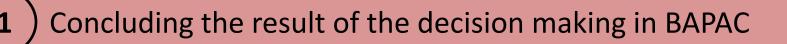


Stakeholder group evaluation of BAPAC system of decision making



Objective - IV

Conclusion of the research



<u>Issues</u>

- 1. Inadequate support of the central authority.
- 2. <u>insufficient coordination and cooperation among</u> <u>the stakeholder groups.</u>
- 3. <u>Insufficient education level of the local community</u> <u>representatives.</u>
- 4. Overlapping management responsibilities.
- 5. Inadequate accountability of the community representative to their constituents.
- 6. Gender inequality

4.2 Concluding the result of the decision making in BAPAC

Opportunities

- 1. <u>Stakeholder groups support the current system of</u> <u>decision making in BAPAC.</u>
- 2. <u>Supporting the presence of local community as a key</u> <u>stakeholder in BAPAC by the government</u> <u>stakeholder group.</u>
- 3. National policy for the developing of such system of decision making in protected area.
- NGOs commitment , strengthening BAPAC institution as a collaborative board in decision making

References

IUCN , Governance of Protected Area . <u>https://cmsdata.iucn.org/downloads/governance_of_pa_chapter_03.pdf</u> WDPA, <u>http://www.wdpa.org/</u>

Ministry of Agriculture, Irrigation and Livestock (MAIL). March-2008. Band-e-Amir Provisional National Park: Preliminary management plan (2008-2011) submitted to NEPA.

Ministry of Agriculture, Irrigation and Livestock (MAIL). April-2009.Draft Program Document-Natural Resource Management(A program under the national agriculture development framework) Ministry of Agriculture Irrigation and Livestock (MAIL).2009. Afghanistan's Fourth National Report to the Convention on Biological Diversity.

National Environmental Protection Agency of Afghanistan (NEPA) & United Nation Environmental Program (UNEP) .2008. Afghanistan Environment.

United Nations Environment Program (UNEP). 2003. Afghanistan Post-Conflict Environmental Assessment.
Asian Development Bank (ADB).2009. Overview of non-governmental organization and civil society Afghanistan.
NGO input and stakeholder participation in natural resource management. 2009 International NGO Journal Vol. 4
(3), pp. 050-056, March, 2009

Mike Alexander .2008. Management Planning for Nature Conservation, A theoretical basis and Practical Guide, UK

Thank you for your attention !